Page 1 of 7

Main Identity

From: "Grothe, Mark B" <mark.b.grothe@boeing.com>
Sent: Wednesday, March 07, 2012 3:48 PM
Alaska Oil

one of our Alaskan Residents

My daughter and son-in-law were in L.A. last week from their home in Anchorage He is a foreman in the oil fields at ANWR.

He has to fly his own plane to get to the job where he spends months at a time in the most God forsaken place this side of Siberia .

He confirmed everything that is in this story, and brought dozens of pictures for pr Our environmentalist friends have forced gas prices up to an impossible rate, forcir enemies, for whatever reason that simply isn't true.

There is enough oil in ANWR to supply the US at our present rate of usage for mor than 200 years. The space that ANWR occupies in Alaska is equivalent to a postag-stamp in the Mojave Desert.

If you won't mind paying \$5.00 a gallon in the very near future try to make sense Something you should know: Oil!!

This is the best presentation on ANWR I have seen.

I would like to add a little more information. A new pipeline a Alaska isn't required since the location for drilling in ANWR i 160 miles from the North Slope Prudhoe Bay pipeline where i be connected. I did not know this.

Second the wildlife love the pipeline since it is heated and pro shelter during the worst times during the winter.

Maybe another question should be asked.


FIRST do you know what ANWR is?

ANSWER: Arctic National Wildlife Refuge.

Now A comparison



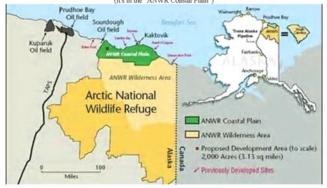
And some perspective?



As a comparison Tisney World in Florida is over 40,000 acres!

NOTE WHERE THE PROPOSED

DEVELOPMENT AREA IS?



THIS IS WHAT THE DEMOCRATS, LIBERALS AND "GREENS" SHOW YOU WHEN THEY TALK ABOUT ANWR and they are right these ARE photographs of ANWR







ISN'T ANWR BEAUTIFUL? WHY
SHOULD WE DRILL HERE
(AND DESTROY) THIS BEAUTIFUL
PLACE?
WELL THAT'S NOT EXACTLY

WELL THAT'S NOT EXACTLY THE TRUTH

Do you remember the map?
The map showed that the proposed drilling area is in the ANWR Coastal Plain. Do those photographs look like a coastal plain to you?
WHAT'S GOING ON HERE?
THE ANSWER IS SIMPLE
THAT IS NOT WHERE THEY ARE
WANTING TO DRILL!
THIS IS WHAT THE PROPOSED
EXPLORATION AREA ACTUALLY
LOOKS LIKE IN THE WINTER



AND THIS IS WHAT IT ACTUALLY

LOOKS LIKE IN THE SUMMER



HERE ARE A COUPLE SCREEN SHOTS FROM GOOGLE EARTH



AS YOU CAN SEE, THE AREA
WHERE THEY ARE TALKING ABOUT
DRILLING IS A BARREN WASTELAND.
OH AND THEY SAY THAT THEY
ARE CONCERNED ABOUT THE EFFECT
ON THE LOCAL WILDLIFE?
HERE IS A PHOTO (SHOT DURING THE
SUMMER) OF THE
"DEPLETED WILDLIFE" SITUATION
CREATED BY DRILLING AROUND

PRUDHOE BAY *


DON'T YOU THINK THAT THE CARIBOU REALLY HATE THAT DRILLING?



HERE'S THAT SAME SPOT DURING THE WINTER.



HEY, THIS BEAR SEEMS TO REALLY HATE THE PIPELINE NEAR PRUDHOE BAY *



*The Prudhoe bay area accounts for 17% of U.S.
Domestic oil production
NOW, WHY DO YOU THINK THAT
THE DEMOCRATS ARE
LYING ABOUT ANWR?
REMEMBER WHEN

AL GORE SAID THAT
THE GOVERNMENT SHOULD WORK TO
ARTIFICIALLY RAISE GAS PRICES
TO \$5.00 A GALLON?
WELL AL GORE
AND HIS FELLOW DEMOCRATS HAVE ALMOST
REACHED THEIR GOAL!

NOW THAT YOU KNOW THAT THE DEMOCRATS HAVE BEEN LYING, WHAT ARE YOU GOING TO DO ABOUT IT?



YOU CAN START BY FORWARDING THIS TO EVERYONE YOU KNOW SO THAT THEY WILL KNOW the truth